INSTAGRAM TRAIL

MANDURAH



IN THE SURROUNDINGS MORE INSTR-WORTHY SPOTS

1. MANDURAH BEACHES

Photo: Lisa Watson Photography

Beach, Avalon Beach and the staircases at Halls Head Beach. Instagrammer. Favourite locations are Blue Bay Beach, Town beaches, Mandurah is a delight for any photographer and With 60 kilometres of coastline and its stretches of white sand

2. CREERY WETLANDS

Location: Darwin Terrace, Dudley Park

the calm and serene vibe of the place. and migratory wetland birds but also a great location to capture are not only an important sanctuary and habitat for both resident Being a wetland of international importance, the Creery Wetlands

3. JETTY AT DAWESVILLE

Location: Estuary Rd, Dawesville

especially at sunrise. who enjoy capturing the serenity at the estuary and the colours, popular location for amateur and professional photographers alike This wooden jetty on the Peel-Harvey Estuary in Dawesville is a

әует *Kienis* **Чагиеу** FOITEST HUY рлелиод dnjəəW әует <mark>әлләсә</mark>ң **9**Ilivs9wbD **Nature** λeg *uitsuA* Junderup dunenneW silivsewed təlni ləəq yinos Erskine S Bark Vəlbud SbləitnəərD spues beaH slleH Silver

With 60km of coastline, 134km² of inland waterways and dozens of nature parks and reserves, we are surrounded by picturesque

truly showcase the heart of Mandurah. Check out these scenic photo spots and insta-worthy places in the Mandurah area.

natural and unique environments just waiting for you to photograph. Plus with stunning sunsets, colourful tasty dishes and quirky 3D art you will be sure to create lasting holiday memories that

Forrest Hwy

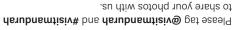
4. LAKE CLIFTON THROMBOLITES

Location: Mount John Rd, Lake Clifton

dating back approximately 570 million years. micro-organisms and represent one of the earliest life forms, Thrombolites are living, breathing rock-like structures built by some astrophotography with the Thrombolites in the foreground: this spot is excellent for stargazing. It's also a truly unique spot for enjoy at any time of day or night. As there isn't any light pollution, Lake Clifton at Yalgorup National Park is a serene, beautiful spot to

bound to get some insta-worthy snaps. to see them. With the beauty of the night sky in the background, you're now, but Lake Clifton is one of the few remaining places in the world hemisphere at 15km in length. Unfortunately, they are mainly extinct years old and the largest 'lake bound' thrombolite reef in the southern The ones at Lake Clifton are thought to be around two thousand

0



MAAUDURAH MANDURAH

Рагк

lenoiteN

dniogley

гаке

Roundary

Old Coast Rd





JDURAH **RELAXED BY NATURE**

VISITMANDURAH.COM



INNER CITY TRAIL

1. MANDURAH WAR MEMORIAL

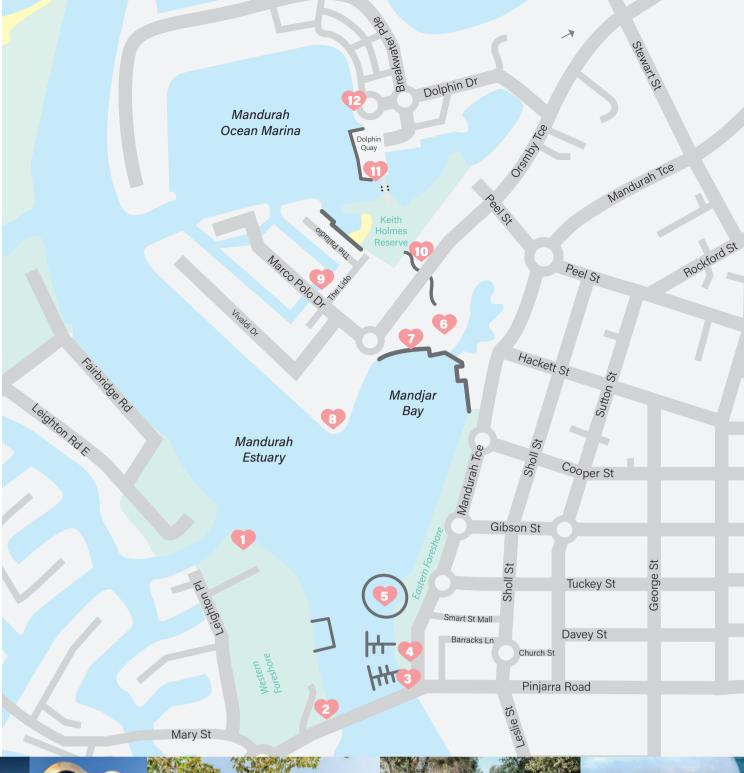
Location: Western Foreshore, near Leighton Place, Mandurah The Mandurah War Memorial not only makes a great photo but also is a touching, ceremonial place serving as an iconic symbol and a place of reflection and rest. It has water flowing through it and into the estuary echoing the lapping of the tide at Anzac Cove. The white pillars rising from the water symbolises the physical journey and emotional tension of the soldiers who courageously stormed the beaches, and rose from the trenches to face the conflict that confronted them. The Memorial is surrounded by New Zealand Christmas trees, the red blossoms a powerful reminder of the sacrifice of war. It also features rows of Rosemary, known to grow wild in the hills of Gallipoli.


2. MEETING PLACE

Location: Western Foreshore, near Mandurah Skate Park, Mandurah Mandurah's traditional name 'Mandjoogoordap' means 'meeting place of the heart.' The 8-metre-tall 'Meeting Place' artwork reflects Mandurah's identity and celebrates the connection people have to the Old Bridge, the estuary and the waterways. It's more than a physical piece of beauty too, it offers a completely immersive experience with LED lighting, sound design as well as seating with reclaimed jarrah timber from the Old Mandurah Bridge.

3. MANDURAH BRIDGE

Location: Cnr Pinjarra Rd/Mandurah Terrace, Mandurah Originally built in 1894, then rebuilt in 1954 and then completely replaced and opened in 2017, the Mandurah Bridge on Old Coast Road is a historic local landmark and traffic bridge across the estuary. There is a strong tradition of fishing under the bridge which started when timber platforms were constructed in the 1890's and remains to this day as one of the most renowned crabbing locations in Perth. The current bridge is lit up at night in different colours which makes it popular for Instagram snaps.





4. FLORAL SWING MURAL

Location: Tuckey Lane (Between 5 and 8 Mandurah Tce), Mandurah

7. THE FRAME

Location: Boardwalk, near Mandurah Boat Hire, Ormsby Terrace Designed by local artist Gary Aitken in 2005, this aluminium sculpture

10.COLOURS OF MANDURAH

Location: Between Ormsby Terrace and Keith Holmes Reserve The colours that make up this colourful walkway have been

Thanks to the community-run organisation Shape Mandurah this laneway was transformed into a Mandurah Instagram hotspot. So don't forget to get your photo taken here.

5. KWILLENA GABI ESTUARY POOL

Location: Eastern Foreshore Mandurah

Named by Bindjareb Boodja Traditional Owners, the unique circular estuary pool Kwillena Gabi aptly translates to "Dolphin Waters" – because you're quite likely to encounter some of the local wildlife while you're there! Though the pool makes for a fantastic insta-shot even without their appearance.

6. THE HEART

Location: Mandjar Square (close to Mandurah Performing Arts Centre)

Mandurah was known as Mandjoogoordap in Noongar language, which translates as 'meeting place of the heart' After European settlement the name was adapted to Mandurah. No visit to Mandurah is complete without a photo in the aluminium heart sculpture which was designed by local artist Gary Aitken. encourages you to interact by framing your view.

8. STINGRAY POINT

Location: near Vivaldi Drive, Mandurah

Stingray Point is a small, grassy reserve with sweeping views of the estuary across Mandjar Bay. A large Morton Bay fig tree and the stunning backdrop of the Mandurah Bridge and Eastern Foreshore makes it a popular location for wedding ceremonies and Instagram snaps. There is also a restored gazebo and jetty which makes for some picturesque photographs.

9. VENETIAN CANALS

Location: Cnr Marco Polo Drive/The Lido, Mandurah Ocean Marina

Venetian Canals in Western Australia! This alone is reason enough to take a snap but they also look pretty. You'll find these lovely European-inspired canals with their luxury apartments throughout much of the city. chosen by locals, inspired by their connections to Mandurah. Artist Will Clark of Blank Walls has created the most vibrant of paths, linking Mandjar Square to Mandurah Ocean Marina in just 250 steps.

11. BOARDWALK@DQ – GIANT MARINE WILDLIFE

Location: Dolphin Quay, Zephyr Mews, Mandurah Ocean Marina

Get your photo with a giant western rock lobster, shark, bottlenose dolphins or blue swimmer crab at Dolphin Quay. A fun way to spend the time while your food is cooked.

12. PELICAN - 3D ART

Location: Dolphin Quay Marina, Cnr Spinnaker Quays/ Dolphin Drive

Did you know that an adult pelican may eat up to 1.8 kilograms of fish per day? Well, this one is particularly hungry and clearly doesn't like to share! Get creative here and snap another fun pic.